WGSIP 22nd session (online) 28-30 October 2020



Coordinating sea ice prediction for the Southern Ocean

François Massonnet

J. Lieser, P. Reid, J. Fyfe, C. M. Bitz, W. Hobbs







Sea Ice Concentration Trends, Feb 2020 Antarctica, are you trying to tell us something? Antarctic sea ice area anomalies (millions of sq km) relative to 1981-2010 1- $\mathbf{0}$ https://nsidc.org/data/g02135 ... and strong regional No significant trend, increasing -1 expressions variability, increasing persistence... 1980 1985 1990 1995 2000 2010 2015 2020 2005 opernicus **C**ECMWF

https://climate.copernicus.eu/sea-ice-cover-february-2020

The New York Times

TRENDING

1 January 2020

New Cruise Ships to Set Sail for Antarctica

Interested in the southernmost continent? Here's a roundup of some of the new ships and itineraries planned for the bucketlist destination.



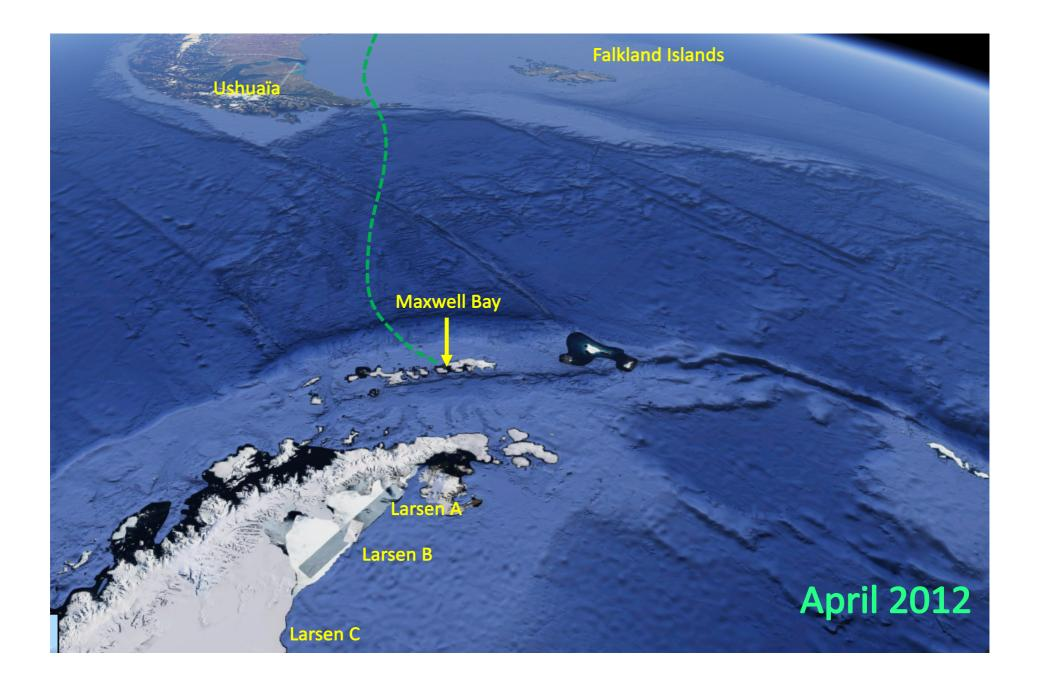
Antarctica21's expedition ship, Ocean Nova, sails through the polar waters in the Antarctic Peninsula Sandra Walser and Antarctica21

According to the <u>International Association of Antarctica Tour</u> <u>Operators</u>, approximately 56,000 tourists visited Antarctica in the 2018-2019 season, a 53 percent increase from the 2014-2015 season.


"Climate change is a chief reason for the increased interest in visiting Antarctica," said Mary Curry, a small ship cruise specialist and travel planner at <u>Adventure Life</u>. "We truly don't know if the region will ever be as magnificent as it is now."

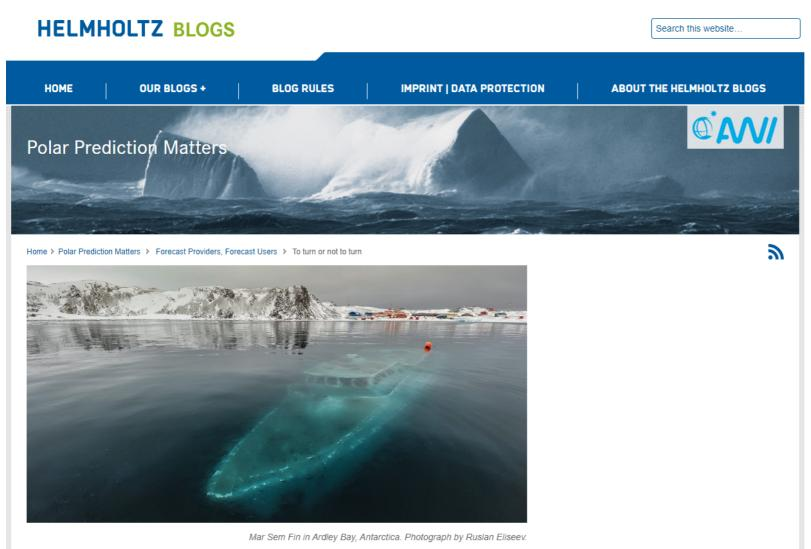
https://www.nytimes.com/2020/01/01/travel/antarctica-cruises.html











To turn or not to turn

https://blogs.helmholtz.de/polarpredictionmatters/2017/11/to-turn-or-not-to-turn/

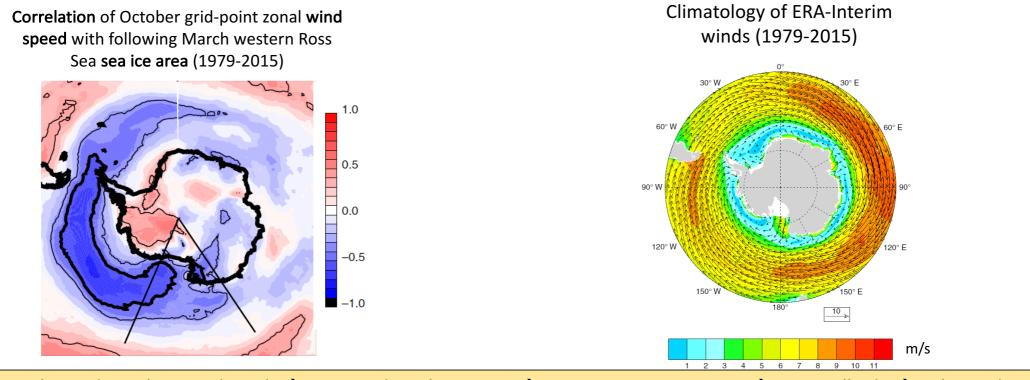




The Sea Ice Prediction Network South (SIPN South) has three main goals:

- Identify existing efforts in Southern Ocean seasonal sea ice forecasting (currently scattered) and build an international network;
- 2) Coordinate realistic prediction test cases and evaluate the skill of current forecast systems;
- 3) Lay the foundations for systematic evaluation of forecasts in the coming years.


A mechanism for summer sea ice predictability in the Southern Ocean



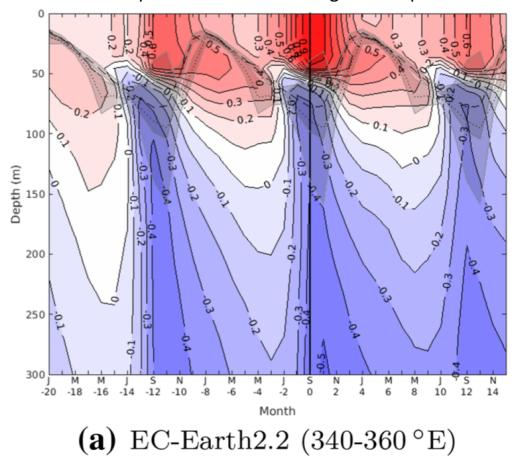
Enhanced October zonal winds \rightarrow Increased ice divergence \rightarrow Lower ice concentration \rightarrow Lower albedo \rightarrow Enhanced shortwave absorption \rightarrow Increased oceanic heat storage \rightarrow Delayed sea ice formation

Holland, Marika M., Edward Blanchard-Wrigglesworth, Jennifer Kay, and Steven Vavrus. "Initial-Value Predictability of Antarctic Sea Ice in the Community Climate System Model 3." *Geophysical Research Letters* 40, no. 10 (May 28, 2013): 2121–24. <u>https://doi.org/10.1002/grl.50410</u>.

A mechanism of reemergence for winter sea ice predictability



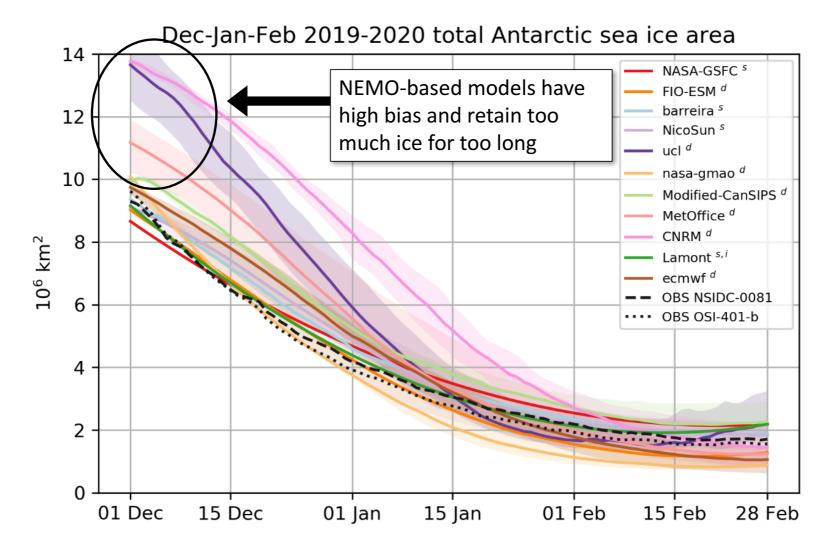
Correlation of September SST and potential temperature at different lags and depths



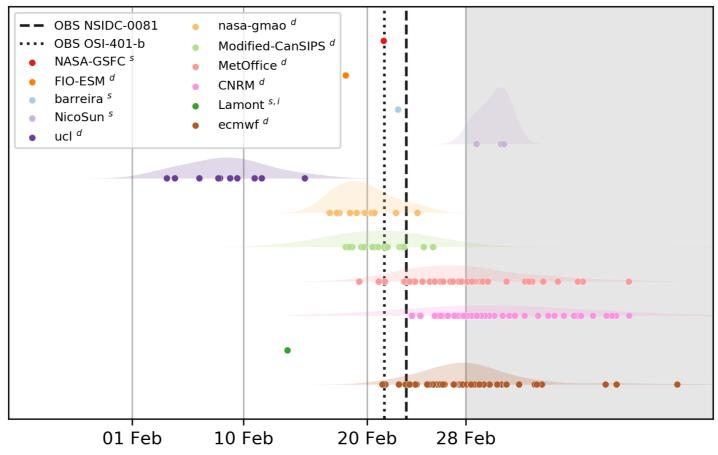
Coordinating 2019-2020 Southern Ocean summer sea ice forecasts

	Contributor name	Short name (in figures)	Forecasting method	# of forecasts	Initialization date	Diagnostics provided
1	Nico Sun	NicoSun	Statistical model	3	Nov. 30 th	SIA + SIC
2	NASA- GMAO	nasa-gmao	Coupled dynamical model	10	Nov. 27 th	SIA + SIC
3	FIO-ESM	FIO-ESM	Coupled dynamical model	1	Nov. 15 th	SIA
4	ECMWF	ecmwf	Coupled dynamical model	51	Nov. 30 th	SIA + rSIA
5	Lamont Sea Ice Group	Lamont	Statistical model	1	Oct. 31 st	SIA + rSIA + SIC (monthly, interp. daily)
6	NASA-GSFC	NASA-GSFC	Statistical model	1	Nov. 30 th	SIA
7	Modified_ CanSIPS	Modified- CanSIPS	Coupled Dynamical Model	20	Nov. 30 th	SIA + rSIA
8	Met Office	MetOffice	Coupled Dynamical Model	42	Nov. 25 th	SIA + rSIA + SIC
9	CNRM	CNRM	Coupled Dynamical Model	51	Nov. 30 th	SIA + rSIA + SIC
10	UCLouvain	ucl	Ocean—sea ice Dynamical Model	10	July 1 st	SIA + rSIA + SIC
11	Sandra Barreira	barreira	Statistical model	1	Nov. 30 th	SIA + SIC

A first glance at predictions: total sea ice area

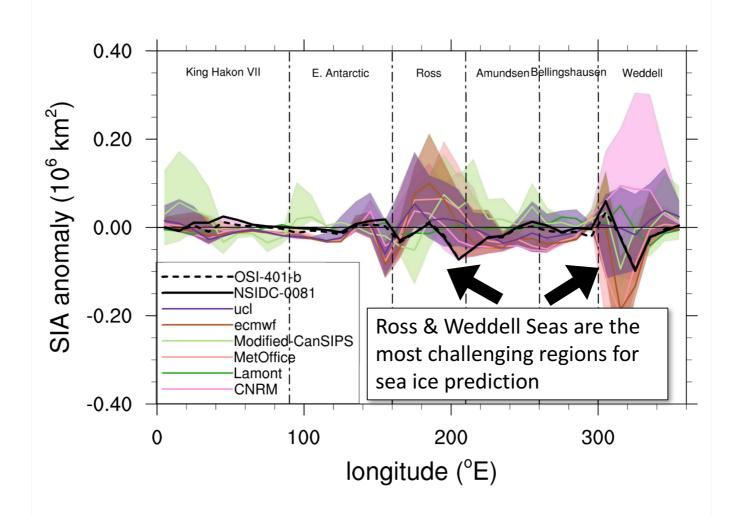


Is the *timing* of the minimum well predicted?

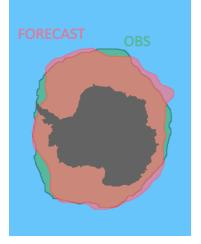


When does the minimum of Antarctic sea ice area occur?

Regional expressions of sea ice area anomalies and forecast errors



Integrated Ice Edge Error: quantification of spatial errors in forecasted sea ice concentration




Integrated Ice Edge Error = Area of overestimation

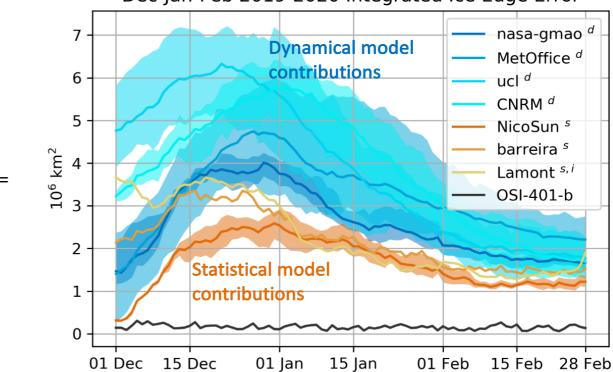
Area of underestimation

+

Goessling, H. F., S. Tietsche, J. J. Day, E. Hawkins, and T. Jung. "Predictability of the Arctic Sea Ice Edge." *Geophysical Research Letters* 43, no. 4 (2016): 1642–50. https://doi.org/10.1002/2015GL067232. Statistical model contributions have on average a lower integrated ice edge error



Integrated Ice Edge Error = Area of overestimation + Area of underestimation



Dec-Jan-Feb 2019-2020 Integrated Ice Edge Error



https://github.com/fmassonn/sipn-south-public https://fmassonn.github.io/sipn-south.github.io/

📮 fmassonn / sipn-so	outh-public				0	Watch 👻	1 🖈 Sta	ar 3	¥ Fork 2
♦ Code (!) Issues ()	0 🕅 Pull requests 0	Projects 0	💷 Wiki	Insights	🌣 Setti	ngs			
Data and scripts to proc Manage topics	cess Sea Ice Prediction No	etwork South (SIF	PN South) a	nalyses.					Edit
🕝 142 commit	ts 🖗	2 branches		♡ 0 release	es		11 3 (contribu	itors
	ts 🥬	2 branches		♥ 0 release Create ne		Jpload files	Find File		or download
	pull request	2 branches		-		Jpload files	Find File	Clone	
Branch: master ▼ New p	pull request		hank W. Hob	Create ne		Jpload files	Find File	Clone mit de31	or download 🕶
Branch: master ▼ New p	pull request		hank W. Hob	Create ne		Jpload files	Find File	Clone mit de31	e or download - b9b 3 days ago
Branch: master ▼ New p fmassonn Fix title Fig IIE data	Dull request EE Fix Barreira's issue (lat us	sed instead of lon, t	hank W. Hob	Create ne		Jpload files	Find File	Clone mit de31	e or download b9b 3 days ago 2 months ago

Conclusions

- As Antarctica becomes a hot spot for research (and tourism) the need for predictive sea ice information on sub-seasonal to seasonal time scales is greater than ever
- Modeling and observational studies show evidence for seasonal Antarctic sea ice predictability
- Dynamical model contributions have large biases even at initial state, and are outperformed by statistical contributions (different from Arctic)
- A YOPP-SH planned **winter SOP** (April-July 2022) will be highly beneficial for SIPN South

Thank you

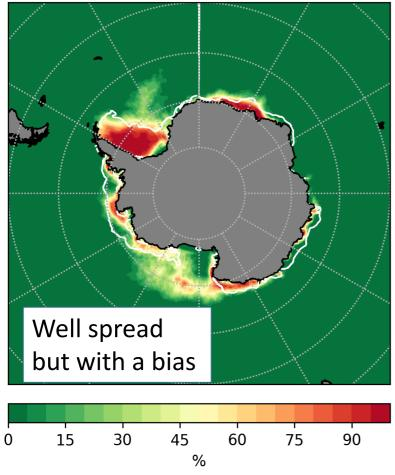


francois.massonnet@uclouvain.be

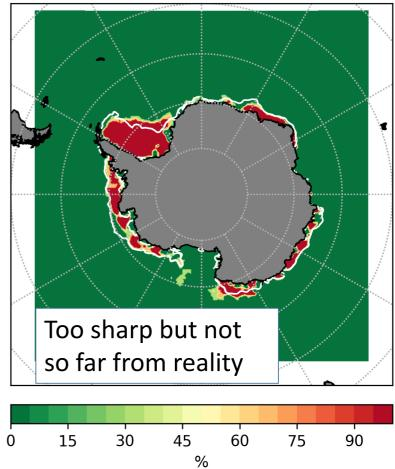
www.climate.be/u/fmasson

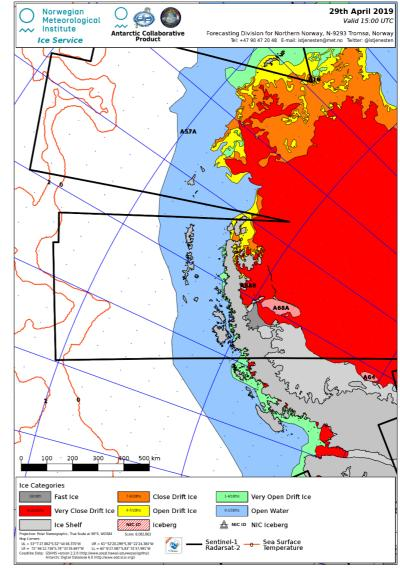
Probability of sea ice presence

Dynamical model (42 forecasts) MetOffice | prob > 15% | 01 February 2019

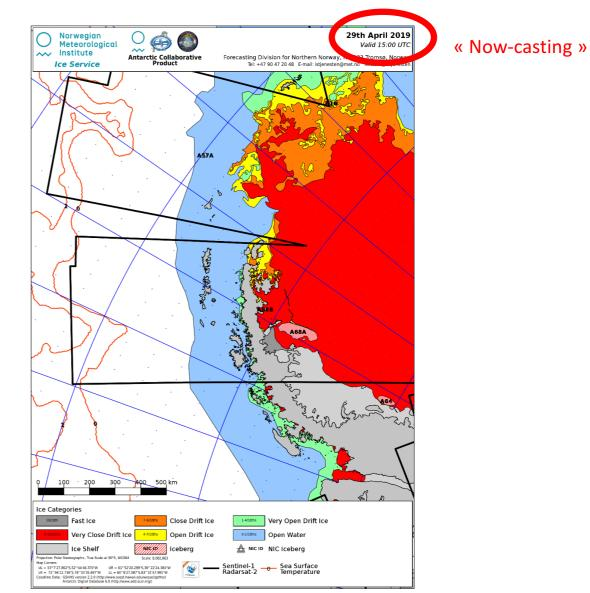


Statistical model (3 forecasts) Nico-Sun | prob > 15% | 01 February 2019

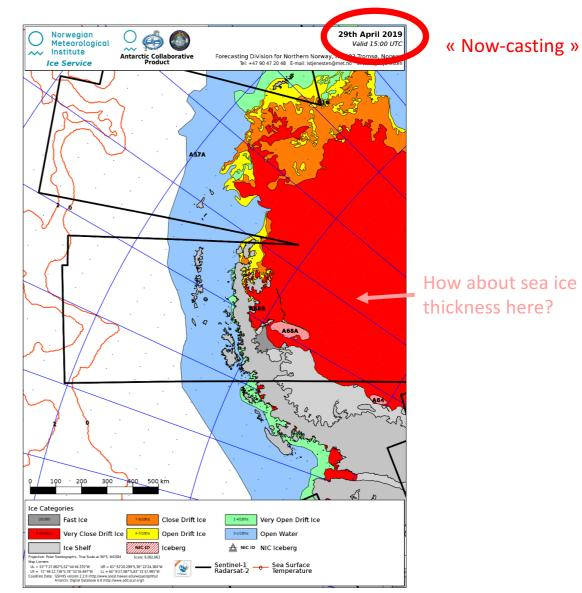




http://polarview.met.no/antarctic/peninsula_20190429.png



http://polarview.met.no/antarctic/peninsula_20190429.png

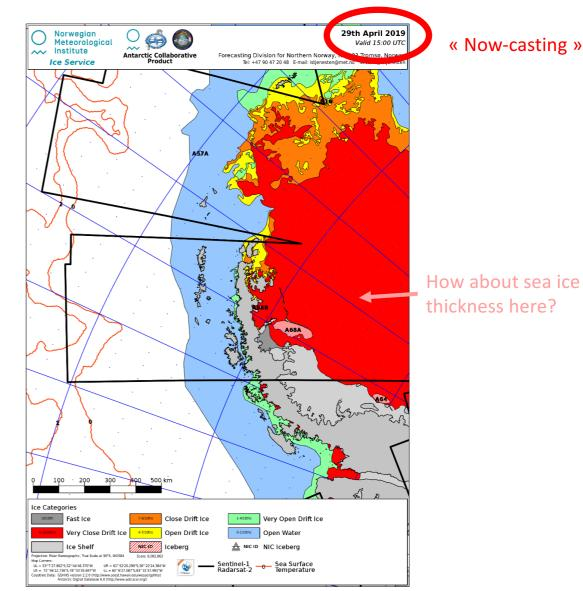


http://polarview.met.no/antarctic/peninsula_20190429.png

Strong need for

- Information on date of sea ice edge
 retreat and advance
- Information on sea ice conditions inside the ice pack

possibly several weeks/months ahead



http://polarview.met.no/antarctic/peninsula_20190429.png